### Rio Tinto Water Engagement Initiative Main Table videoconference

Wednesday, July 8, 2020



• Recognize tragic loss: Stuart Sinclair

#### Draft Agenda

- Agenda review and action item update
- Discuss and develop draft pathway for Sandy Beach flooding
- Discuss and confirm necessary improvements to Flow Facts
- Southside information gathering update
- Discussion and confirmation of WEI plan development

## Agenda (2)

- Interests and issues
  - Review and refine interests and issues that have been raised by the Main Table participants
  - Identify "what matters" to facilitate the process team developing draft objectives and performance measures over the summer break
- Next meeting dates
- Proposed agenda additions:
  - reservoir level discussion
  - Big Bar slide update

• ACTION ITEM: Rahul to update wording and send letter to the Nechako White Sturgeon Recovery Initiative (NWSRI).

#### • Update

- revised letter based on WEI participant comments
- sent letter to NWSRI representatives on Thursday, June 25, 2020
- included a copy of the letter sent in the WEI meeting reading package
- Following up with NWSRI representatives about next steps

- ACTION ITEM: Jason to provide the Draft Execution Plan to the Main Table for review
- Update:
  - Draft execution plan sent as part of the prereading package last week
  - Execution plan to be discussed today
  - Writing mandate to be confirmed today

- ACTION ITEM: TWG to provide List of Interests to Main Table to inform decisions on next steps in the WEI process
- Update:
  - List sent as part of the pre-reading package
  - To be discussed today

- ACTION ITEM: Rahul to put dredging the narrows on list of interests to discuss.
- Update:
  - Tahtsa Narrows dredging interest added to the overall interest list

- ACTION ITEM: TWG to work with the DOV to update the flooding report
- Update:
  - Jayson and Rahul met with Kevin to discuss the Sandy Beach concept
  - Discussed available information
  - Concept will be discussed today

- ACTION ITEM: TWG to look at the STMP flows and report back to the Main Table.
- Update:
  - STMP recognized as a Main Table interest
  - Need to better understand concerns

#### Sandy Beach flooding concept

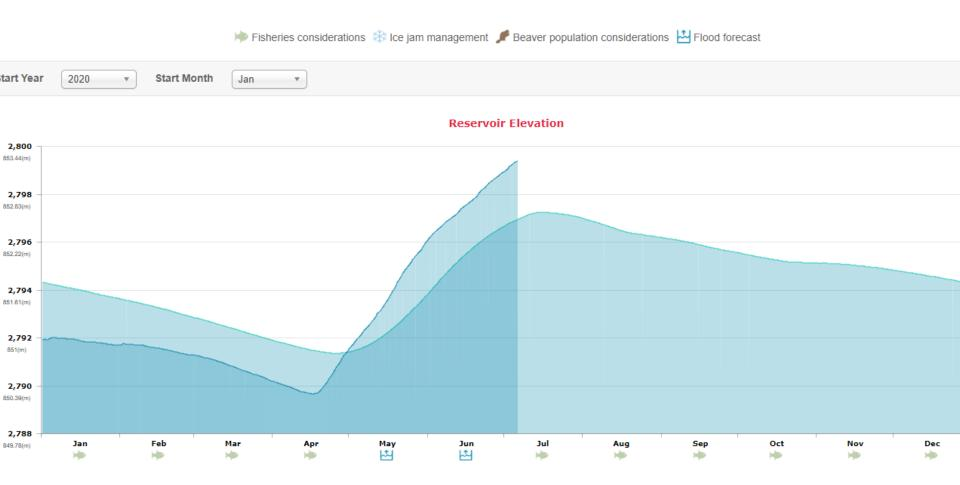
#### **Improvements to Flow Facts**

- WEI focussed on identifying ways of improving Rio Tinto operations in the Nechako region.
- Interests and mechanisms related to improving Rio Tinto communication methods have been identified by you.
- One of the tools currently used to communicate information about Nechako operations is Flow Facts.

#### **Flow Facts**

- Flow Facts provides a variety of information about Nechako operations, including:
  - Key highlights, including the status of specific components in the previous week, and some forward-looking projections,
  - Reservoir status
  - Skins Lake Spillway status
  - Nechako River flow at Vanderhoof
  - Snowpack information
  - Real-time hydrometric data

#### **Reservoir elevation**



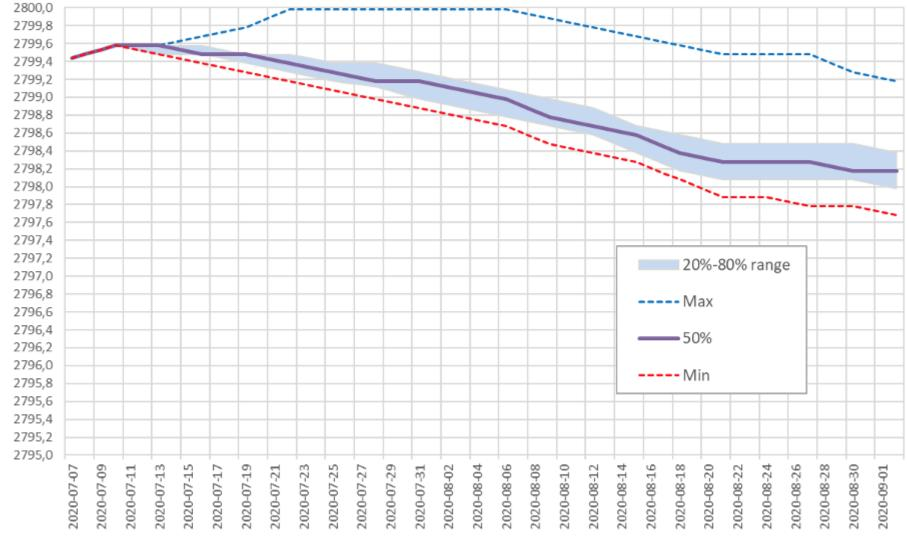
#### **Reservoir elevation**

• Each Flow Facts includes links to "reservoir elevation".

https://nechako.riotintoflowfacts.com/#reservoir.

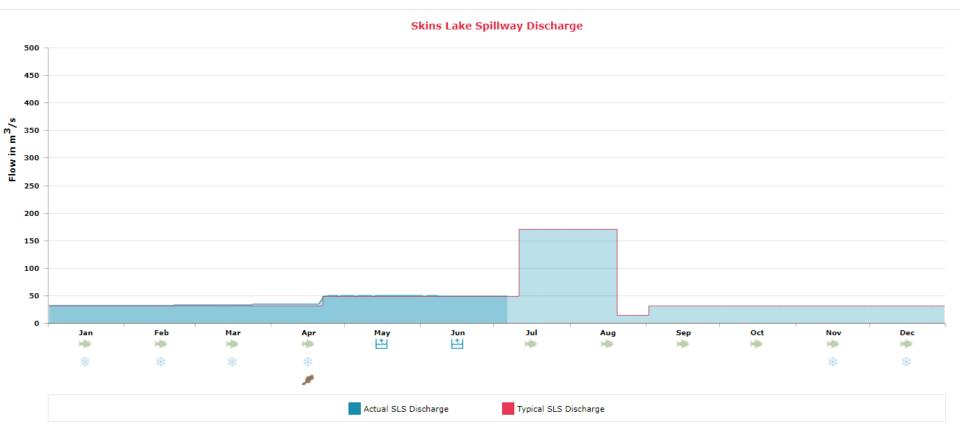
- The graphs show:
  - actual reservoir elevation since the beginning of the calendar year
  - the current reservoir elevation
  - average elevation by date
  - provides notes on various management considerations
- What is missing from the information currently being provided?

#### NECHAKO RESERVOIR Observed and projections 2020 7 July Projections



# Reservoir Elevation (ft)

#### **Skins Lake Spillway Discharge**



#### **Skins Lake Spillway Discharge**

- Each Flow Facts includes a link to a "Skins Lake Spillway Discharge" webpage. <u>https://nechako.riotintoflowfacts.com/#sls</u>
- The site shows:
  - actual discharge at Skins Lake Spillway since the beginning of the calendar year
  - typical discharge by date
  - expected changes
  - provides information on various management considerations.
- What is missing from the information currently being provided?

18

#### **Nechako River Flow at Vanderhoof**

600 500 8/8 800 The m 800 South 80 200 100 0 Aug Jan Feb Mar May Jun Jul Sep Oct Nov Dec Apr Ł 1 ----1 -----\* £ Actual Flow Vanderhoof Typical Flow Vanderhoof Historical Minimum

**Nechako River at Vanderhoof** 

#### **Nechako River Flow at Vanderhoof**

- Each Flow Facts includes a link to a "Nechako River at Vanderhoof" webpage. <u>https://nechako.riotintoflowfacts.com/#vande</u> <u>rhoof</u>.
- The site shows actual flow at Vanderhoof since the beginning of the calendar year.
- The website also provides information on various management considerations.

#### Expected Vanderhoof Discharge 7 July 2020 forecast

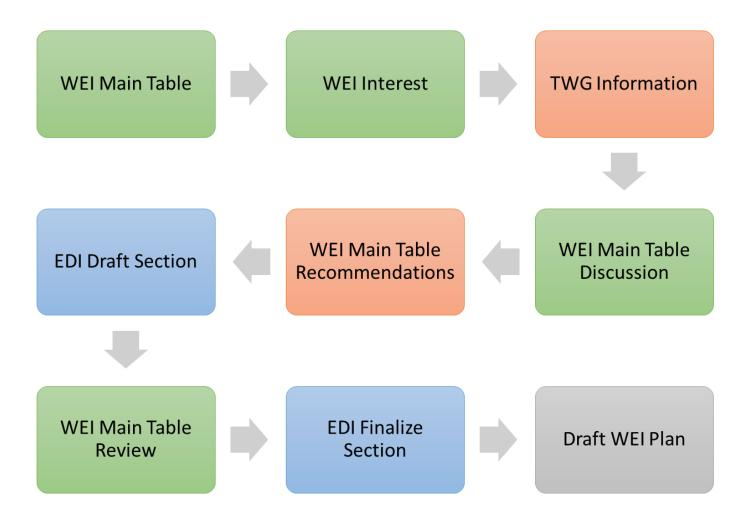


#### Southside information gathering update

#### WEI plan development

- Draft Execution Plan sent last week as part of reading package has two main sections:
  - 1. Development Approach for the WEI Management Plan
  - 2. Proposed Overview of the WEI Management Plan (Table of Contents)

#### **Development Approach Section**



#### **Contents Overview Section**

- WEI Management Plan proposed to have three main sections:
  - Background Information: Current Rio Tinto Operations, WEI Context and Purpose, Environmental Context, etc.
  - **2. Recommendations**: Flow, Non-flow, Communications for Reservoir and River
  - **3. Adaptive Management**: Post implementation approach

#### **Three Distinct Areas**

- Nechako Reservoir: East of the Tunnel entrance and "south" of the Skins Lake Spillway and Kenney Dam.
- 2. Cheslatta/Murray Lake System: East of the Skins Lake Spillway and west of Cheslatta Falls.
- **3. Nechako River**: East of Cheslatta Falls to Prince George. Includes channel north of Kenney Dam to the Cheslatta Falls.

#### Plan development next steps

- Do you have comments? Please raise them now, or get in touch with Jason or Rahul
- Incorporate feedback into the draft Execution
  Plan
- Finalize Execution Plan

→ Begin development of the WEI Management Plan by drafting sections for Main Table Review.

#### **Issues and Interests**

- Review and refine interests and issues that have been raised by the Main Table participants
- Identify "what matters" to facilitate the process team developing draft objectives and performance measures over the summer break

#### WEI Table Accomplishments

- Formed WEI Table
- Approved process Guiding Principles
- 12 Main Table meetings to date, 7 in-person, 5 remotely
- Participated in a field trip to the Southside
- Formed and activated Technical Working Group
- Developed mapping
- Compiled overflight photos
- Formed and activated Communication Working Group

#### WEI Table Accomplishments (2)

- Continue to collaboratively identify issues and interests
- Forming strategic partnership with the Nechako White Sturgeon Recovery Initiative
- Received presentations on:
  - Hydrographs
  - Salmon
  - Climate change
  - River geomorphology
  - Nechako sturgeon

#### WEI Table Accomplishments (3)

- Understanding and advancing practical improvements (e.g. reservoir, communication)
- Forming objectives and performance measures to build and analyse improved flow scenarios
- Starting to build the WEI path and plan that will help address long-standing issues

# Thank you for all of your hard work, dedication, and collaboration!

#### See you in September

